

299 Yankeetown Street

299 Yankeetown Street, Mount Sterling, Ohio 43143

Property Features

- 23,000± SF Multi-purpose building
- Formerly an IGA grocery store
- Adjacent to Family Dollar
- Heavy Power
- 1 Dock / 2 Drive-in
- Situated in the heart of Mount Sterling
- Access to I-71 only 7 minutes
- Located only 20 minutes south of Grove City

Sale Price: \$399,999



For more information:

Dan Sheeran, Jr.

614 629 5228 • djsheeran@ohioequities.com

Mike Semon

614 629 5217 • mjsemon@ohioequities.com

Dan Sheeran

614 629 5216 • dsheeran@ohioequities.com

NO WARRANTY OR REPRESENTATION, EXPRESS OR IMPLIED, IS MADE AS TO THE ACCURACY OF THE INFORMATION CONTAINED HEREIN, AND THE SAME IS SUBMITTED SUBJECT TO ERRORS, OMISSIONS, CHANGE OF PRICE, RENTAL OR OTHER CONDITIONS, PRIOR SALE, LEASE OR FINANCING, OR WITHDRAWAL WITHOUT NOTICE, AND OF ANY SPECIAL LISTING CONDITIONS IMPOSED BY OUR PRINCIPALS NO WARRANTIES OR REPRESENTATIONS ARE MADE AS TO THE CONDITION OF THE PROPERTY OR ANY HAZARDS CONTAINED THEREIN ARE ANY TO BE IMPLIED.


NAI Ohio Equities 605 S Front Street, Columbus, OH 43215 614 224 2400

ohioequities.com





Exterior Photos














Interior Photos

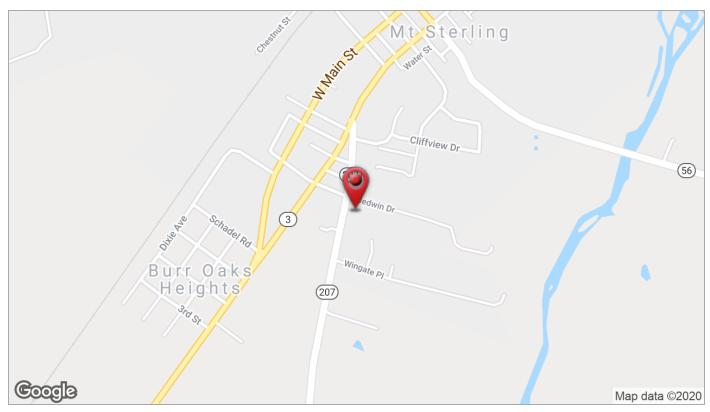








Location Maps





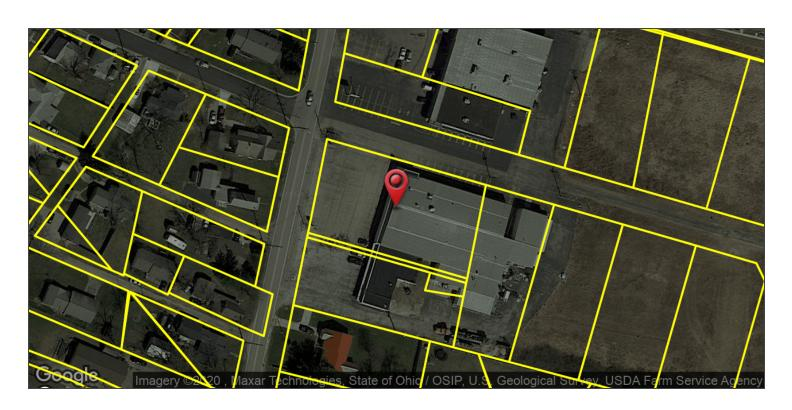






Aerial View

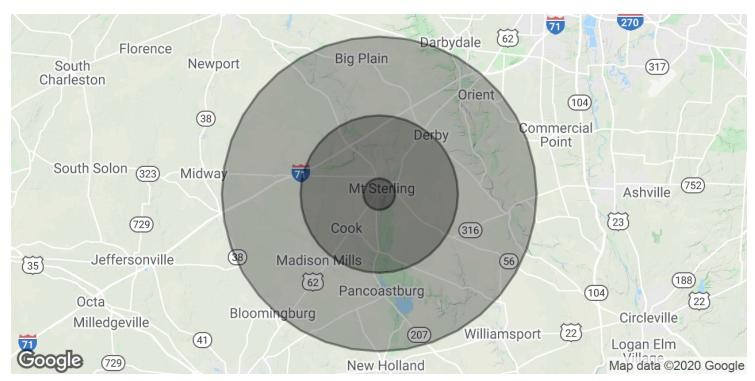








Demographics



POPULATION	1 MILE	5 MILES	10 MILES
Total Population	312	5,530	19,224
Median age	41.7	39.7	39.0
Median age (Male)	40.6	38.8	37.7
Median age (Female)	43.0	40.9	37.0
HOUSEHOLDS & INCOME	1 MILE	5 MILES	10 MILES
HOUSEHOLDS & INCOME	1 MILE	3 MILES	TO MILLES
Total households	129	2,114	6,418
# of persons per HH	2.4	2.6	3.0
Average HH income	\$78,851	\$74,089	\$68,922
Average house value	\$146,369	\$144,123	\$165,163

^{*} Demographic data derived from 2010 US Census

