

2104 Rock Springs Rd N, Apopka, Florida, 32712 Ring: 1 mile radius

Prepared by Esri Latitude: 28.71523 Longitude: -81.50929

Summary	Cer	nsus 2010		2016		
Population		4,813		5,233		
Households		1,643		1,750		
Families		1,241		1,311		
Average Household Size		2.93		2.99		
Owner Occupied Housing Units		1,402		1,432		
Renter Occupied Housing Units		241		318		
Median Age		35.5		36.2		
Trends: 2016 - 2021 Annual Rate		Area		State		Nat
Population		1.64%		1.29%		0
Households		1.45%		1.21%		C
Families		1.35%		1.13%		C
Owner HHs		1.36%		1.09%		0
Median Household Income		2.77%		2.52%		1
			20	016	20	021
Households by Income			Number	Percent	Number	Pe
<\$15,000			235	13.4%	261	1
\$15,000 - \$24,999			118	6.7%	141	
\$25,000 - \$34,999			214	12.2%	139	
\$35,000 - \$49,999			225	12.9%	192	1
\$50,000 - \$74,999			355	20.3%	359	1
\$75,000 - \$99,999			257	14.7%	324	1
\$100,000 - \$149,999			251	14.3%	343	1
\$150,000 - \$199,999			72	4.1%	95	
\$200,000+			22	1.3%	27	
\$200,000+			22	1.5 /0	21	
Median Household Income			\$54,102		\$62,028	
Average Household Income			\$65,952		\$73,593	
Per Capita Income			\$21,799		\$24,086	
	Census 20	10	20	016	20	021
Population by Age	Number	Percent	Number	Percent	Number	Pe
0 - 4	396	8.2%	411	7.9%	429	
5 - 9	403	8.4%	415	7.9%	447	
10 - 14	373	7.7%	412	7.9%	461	
15 - 19	318	6.6%	342	6.5%	398	
20 - 24	248	5.2%	292	5.6%	293	
25 - 34	633	13.2%	657	12.6%	750	1
35 - 44	787	16.4%	748	14.3%	752	1
45 - 54	669	13.9%	744	14.2%	763	1
55 - 64	520	10.8%	607	11.6%	642	1
65 - 74	293	6.1%	390	7.5%	469	
75 - 84	133	2.8%	167	3.2%	213	
85+	40	0.8%	47	0.9%	58	
	Census 2010		2016		58 2021	
Race and Ethnicity	Number	Percent	Number	Percent	Number	-
White Alone	3,409	70.8%	3,513	67.1%	3,656	ϵ
Black Alone	636	13.2%	748	14.3%	855	1
American Indian Alone	24	0.5%	29	0.6%	36	_
Asian Alone	159	3.3%	191	3.7%	227	
Pacific Islander Alone	1	0.0%	1	0.0%	1	
Some Other Race Alone	393	8.2%	506	9.7%	611	1
Two or More Races	192	4.0%	244	9.7% 4.7%	291	1
TWO OF MOTE RACES	192	4.0%	2 44	4./%	291	
Hispanic Origin (Any Race)	1,141	23.7%	1,477	28.2%	1,832	3
inspaine origin (Any Nace)	1,171	23.7 /0	±, = //	20.2 /0	1,002	J

January 20, 2017

©2016 Esri Page 1 of 6

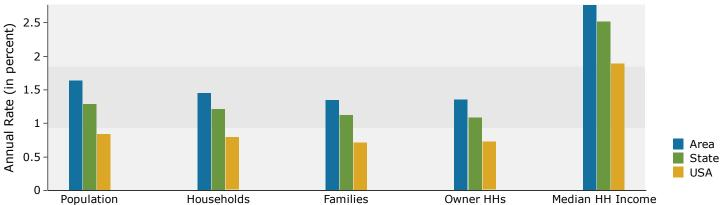


2104 Rock Springs Rd N, Apopka, Florida, 32712 Ring: 1 mile radius

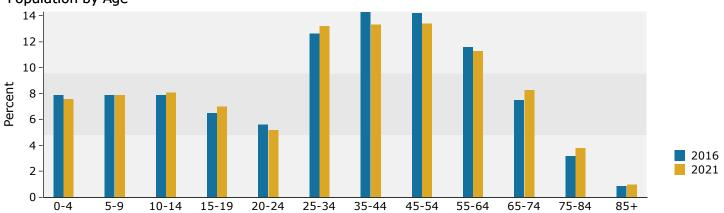
Prepared by Esri Latitude: 28.71523

Longitude: -81.50929

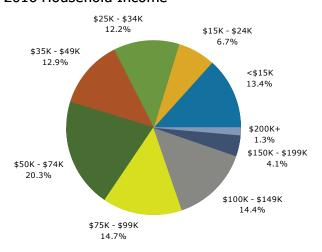




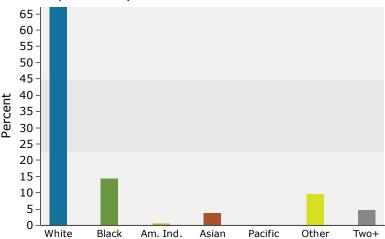
Population by Age



2016 Household Income



2016 Population by Race



2016 Percent Hispanic Origin: 28.2%



2104 Rock Springs Rd N, Apopka, Florida, 32712 Ring: 3 mile radius

Prepared by Esri Latitude: 28.71523 Longitude: -81.50929

Summary	Cer	sus 2010		2016		20	
Population		39,422		43,916		48,	
Households		13,847		15,163		16,	
Families		10,693		11,625		12,	
Average Household Size		2.84		2.89		2	
Owner Occupied Housing Units		11,571		12,125		13,	
Renter Occupied Housing Units		2,276		3,039		3,	
Median Age		37.5		38.4		3	
Trends: 2016 - 2021 Annual Rate		Area		State		Natio	
Population		2.03%		1.29%		0.8	
Households		1.88%		1.21%		0.7	
Families		1.80%		1.13%		0.7	
Owner HHs		1.79%		1.09%		0.7	
Median Household Income		4.02%		2.52%		1.8	
				16		2021	
Households by Income			Number	Percent	Number	Per	
<\$15,000			1,313	8.7%	1,382	8	
\$15,000 - \$24,999			1,255	8.3%	1,494	9	
\$25,000 - \$34,999			1,409	9.3%	919	5	
\$35,000 - \$49,999			1,755	11.6%	1,136	6	
\$50,000 - \$74,999			3,134	20.7%	3,251	19	
\$75,000 - \$99,999			2,283	15.1%	3,027	18	
\$100,000 - \$149,999			2,631	17.4%	3,621	21	
\$150,000 - \$199,999			795	5.2%	1,083	6	
\$200,000+			588	3.9%	729	4	
Median Household Income			\$62,249		\$75,811		
Average Household Income			\$79,054		\$89,270		
Per Capita Income			\$27,122		\$30,362		
	Census 20	10	20	16	20	021	
Population by Age	Number	Percent	Number	Percent	Number	Per	
0 - 4	2,919	7.4%	3,040	6.9%	3,222	6	
5 - 9	2,874	7.3%	3,202	7.3%	3,452	7	
10 - 14	2,815	7.1%	3,135	7.1%	3,697	7	
15 - 19	2,614	6.6%	2,670	6.1%	3,122	6	
20 - 24	1,992	5.1%	2,388	5.4%	2,258	4	
25 - 34	5,026	12.7%	5,468	12.5%	6,126	12	
35 - 44	6,088	15.4%	6,167	14.0%	6,611	13	
45 - 54	6,003	15.2%	6,364	14.5%	6,532	13	
55 - 64	4,673	11.9%	5,635	12.8%	6,173	12	
65 - 74	2,564	6.5%	3,718	8.5%	4,611	9	
75 - 84	1,364	3.5%	1,551	3.5%	2,085	4	
85+	490	1.2%	580	1.3%	669	1	
	Census 20		2016		2021		
Race and Ethnicity	Number	Percent	Number	Percent	Number	Pero	
White Alone	28,499	72.3%	30,183	68.7%	32,071	66	
Black Alone	5,680	14.4%	6,950	15.8%	8,189	16	
American Indian Alone	137	0.3%	162	0.4%	189	0	
Asian Alone	1,235	3.1%	1,546	3.5%	1,898	3	
Pacific Islander Alone	28	0.1%	37	0.1%	45	0	
Some Other Race Alone	2,659	6.7%	3,494	8.0%	4,298	8	
Two or More Races	1,184	3.0%	1,543	3.5%	1,868	3	
TWO OF MOTE Races							
Hispanic Origin (Any Race)	8,679	22.0%	11,505	26.2%	14,550	30.	

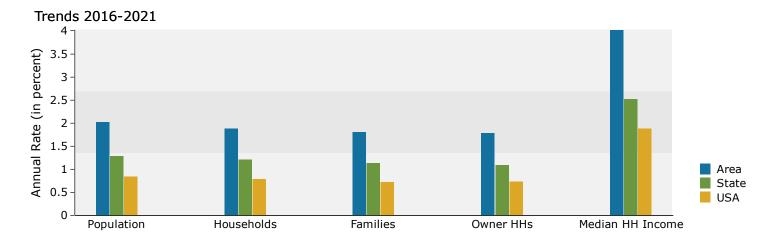
January 20, 2017

©2016 Esri Page 3 of 6

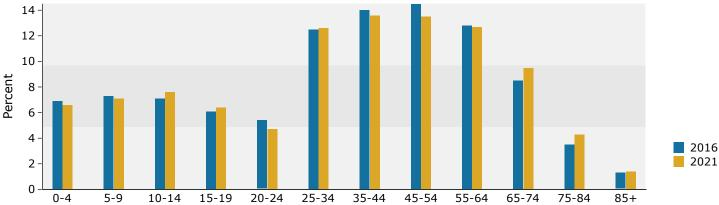


2104 Rock Springs Rd N, Apopka, Florida, 32712 Ring: 3 mile radius

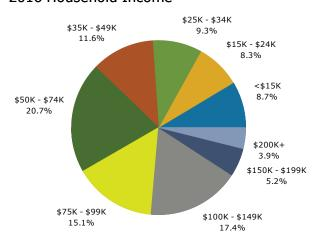
Prepared by Esri Latitude: 28.71523 Longitude: -81.50929



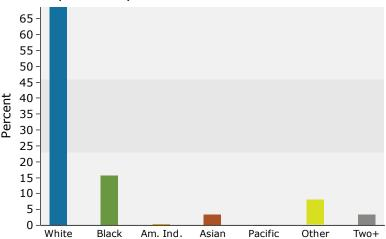
Population by Age 14



2016 Household Income



2016 Population by Race



2016 Percent Hispanic Origin: 26.2%



2104 Rock Springs Rd N, Apopka, Florida, 32712 Ring: 10 mile radius

Prepared by Esri Latitude: 28.71523 Longitude: -81.50929

Summary	Cei	nsus 2010		2016		
Population		343,234		374,958		40
Households		128,661		137,767		14
Families		89,159		94,834		10
Average Household Size		2.65		2.71		
Owner Occupied Housing Units		86,789		86,913		ç
Renter Occupied Housing Units		41,872		50,854		į
Median Age		37.3		38.2		
Trends: 2016 - 2021 Annual Rate		Area		State		Na
Population		1.59%		1.29%		
Households		1.42%		1.21%		
Families		1.37%		1.13%		
Owner HHs		1.31%		1.09%		
Median Household Income		2.68%		2.52%		
		2.0070	20	16	20	021
Households by Income			Number	Percent	Number	У— — Р
<\$15,000			14,143	10.3%	14,760	Г
\$15,000 \$15,000 - \$24,999			14,599	10.6%	17,814	
\$25,000 - \$24,999 \$25,000 - \$34,999			15,349	11.1%	10,598	
\$35,000 - \$34,999 \$35,000 - \$49,999			19,357	14.1%	13,853	
\$55,000 - \$49,999 \$50,000 - \$74,999			26,633	19.3%	30,808	
\$75,000 - \$74,999 \$75,000 - \$99,999			26,633 17,156	19.5%	21,621	
\$100,000 - \$149,999			18,378	13.3%	23,460	
\$150,000 - \$199,999			6,481	4.7%	8,440	
\$200,000+			5,671	4.1%	6,510	
Median Household Income			\$53,593		\$61,167	
Average Household Income			\$74,179		\$81,800	
Per Capita Income			\$27,437		\$29,987	
	Census 20	10	20	16	20	021
Population by Age	Number	Percent	Number	Percent	Number	P
0 - 4	22,380	6.5%	23,256	6.2%	24,896	
5 - 9	23,076	6.7%	24,023	6.4%	25,210	
10 - 14	24,517	7.1%	25,212	6.7%	27,035	
15 - 19	24,196	7.0%	23,888	6.4%	25,255	
20 - 24	20,962	6.1%	24,583	6.6%	24,058	
25 - 34	45,521	13.3%	50,919	13.6%	56,864	
35 - 44	48,816	14.2%	49,575	13.2%	53,694	
45 - 54	52,400	15.3%	52,689	14.1%	51,879	
55 - 64	40,476	11.8%	48,130	12.8%	52,293	
65 - 74	23,070	6.7%	31,771	8.5%	38,892	
75 - 84	12,656	3.7%	14,865	4.0%	18,785	
85+	5,165	1.5%	6,048	1.6%	6,781	
	Census 20		2016		2021	
Race and Ethnicity	Number	Percent	Number	Percent	Number	Р
White Alone	224,733	65.5%	234,572	62.6%	244,751	
Black Alone	76,017	22.1%	87,336	23.3%	97,722	
American Indian Alone	1,436	0.4%	1,674	0.4%	1,931	
Asian Alone	11,882	3.5%	14,195	3.8%	16,722	
Pacific Islander Alone	222	0.1%	269	0.1%	309	
Some Other Race Alone	18,598	5.4%	23,820	6.4%	28,649	
Two or More Races	10,347	3.0%	13,093	3.5%	15,559	
	•		,		,	
	64,144	18.7%	83,036	22.1%	102,630	

January 20, 2017

©2016 Esri Page 5 of 6



0

Population

Households

Demographic and Income Profile

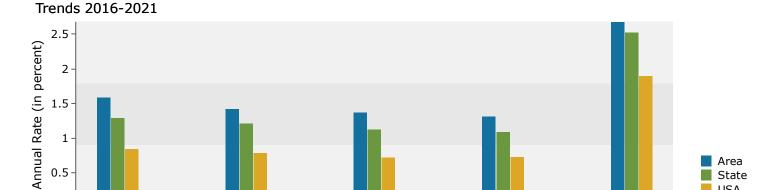
2104 Rock Springs Rd N, Apopka, Florida, 32712 Ring: 10 mile radius

Prepared by Esri Latitude: 28.71523

Longitude: -81.50929

USA

Median HH Income

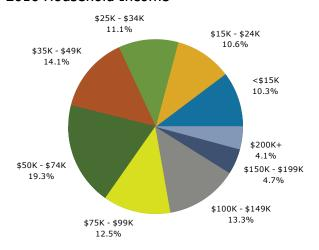


Families

Population by Age 14 12 10 8 6 4 2016 2021 2 35-44 5-9 55-64

2016 Household Income

0-4



10-14

15-19

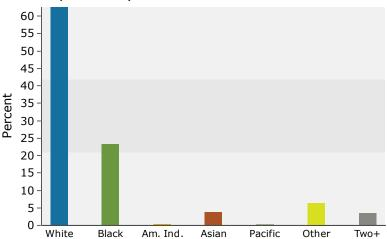
20-24

25-34

2016 Population by Race

45-54

Owner HHs



65-74

75-84

85+

2016 Percent Hispanic Origin: 22.1%