

# FOR SALE OR LEASE

#### Office / Warehouse

715 E. 11th Avenue Cordele, Crisp County, Georgia 31015



EBERHARDT & BARRY



- 3,050± SF Warehouse with Office (61' X 50')
  - 400± SF Office (Renovated in 2016)
    - One restroom
  - 2.650± SF Warehouse
    - 12' 14' ceiling height
    - Fluorescent light fixtures
    - Gas heaters in warehouse
    - One 10' X 10' drive-in door on front
    - One 10' X 10' dock high roll-up door on rear
- .912± Acres
  - 175'± frontage, 215'± depth
- Zoned Industrial
- Built in 1968
- All public utilities serve the site.

**SALES PRICE: \$85,000** 

**LEASE RATE: \$895 PER MONTH, NNN** 

Created 6/18/19

#### **Contact Information - Owner/Agents:**

ART BARRY III, SIOR abarry@cbcworldwide.com

Phone: (478) 746-8171 Cell: (478) 731-8000 PATRICK BARRY, IV

pbarry@cbcworldwide.com Phone: (478) 746-8171 Cell: (478) 718-1806 Coldwell Banker Commercial Eberhardt & Barry Inc. 990 Riverside Drive Macon, Georgia 31201 (800) 926-0990



**PHOTOS** 

715 E. 11th Avenue - Cordele, GA 31015









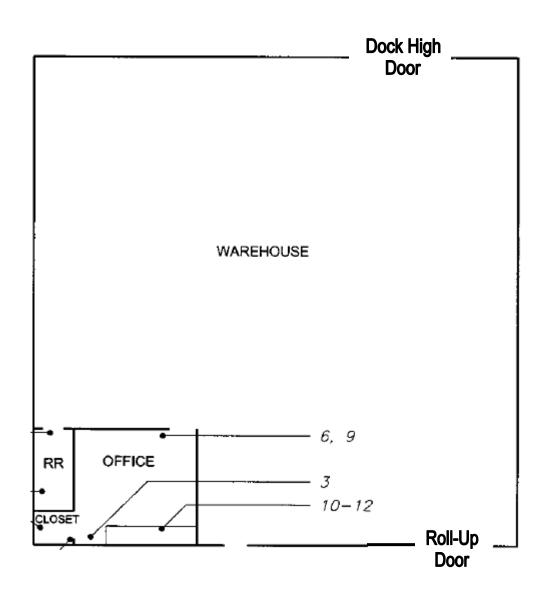




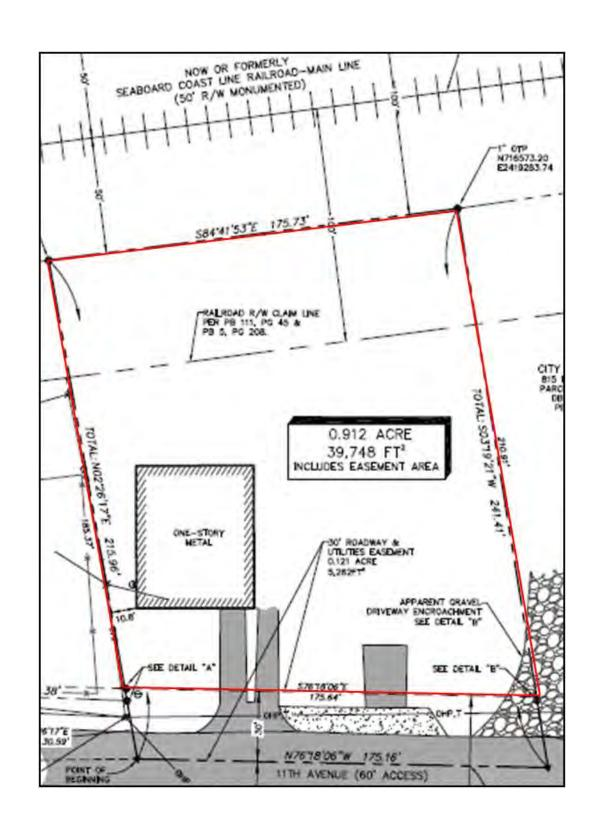
















715 E. 11th Avenue - Cordele, GA 31015

**MAPS** 







## Demographic and Income Profile

Crisp County, GA
Crisp County, GA (13081)
Geography: County

Prepared by Esri

Summary	Cer	nsus 2010		2018		20
Population		23,439		22,808		22,2
Households		9,079		8,817		8,5
Families		6,295		6,038		5,8
Average Household Size		2,53		2.54		2.
Owner Occupied Housing Units		5,273		4,965		4,9
Renter Occupied Housing Units		3,806		3,852		3,6
Median Age		38.0		39.7		40
Trends: 2018 - 2023 Annual Rate		Area		State		Nation
Population		-0.47%		1.10%		0.83
Households		-0.52%		1.08%		0.7
Families		-0.63%		0.99%		0.7
Owner HHs		0.06%		1.52%		1.1
Median Household Income		1.28%		1.68%		2.5
			2018		2023	
Households by Income			Number	Percent	Number	Perc
<\$15,000			2,011	22.8%	1,722	20.
\$15,000 - \$24,999			1,148	13.0%	1,084	12.
\$25,000 - \$34,999			1,018	11.5%	1,008	11.
\$35,000 - \$49,999			1,328	15.1%	1,314	15.
\$50,000 - \$74,999			1,481	16.8%	1,501	17.
\$75,000 - \$99,999			797	9.0%	795	9.
\$100,000 - \$149,999			646	7.3%	748	8.
\$150,000 - \$199,999			259	2.9%	284	3.
\$200,000+			129	1.5%	134	1.
*********			750	216.05	1000	120
Median Household Income			\$36,947		\$39,371	
Average Household Income			\$51,320		\$56,394	
Per Capita Income			\$20,100		\$22,011	
100-00-00-00-0	Census 20	ensus 2010 2018		18	2023	
Population by Age	Number	Percent	Number	Percent	Number	Perc
0 - 4	1,696	7.2%	1,525	6.7%	1,452	6.
5 - 9	1,679	7.2%	1,511	6.6%	1,456	6.
10 - 14	1,676	7.2%	1,495	6.6%	1,458	6.
15 - 19	1,709	7.3%	1,425	6.2%	1,379	6.
20 - 24	1,378	5.9%	1,387	6.1%	1,241	5.
25 - 34	2,739	11.7%	2,808	12.3%	2,644	11.
35 - 44	2,836	12.1%	2,596	11.4%	2,597	11.
45 - 54	3,289	14.0%	2,766	12.1%	2,532	11.
55 - 64	3,164	13.5%	3,216	14.1%	2,965	13.
65 - 74	1,760	7.5%	2,545	11.2%	2,763	12.
75 - 84	1,084	4.6%	1,071	4.7%	1,341	6.
85+	429	1.8%	463	2.0%	451	
05+						2.
Race and Ethnicity	Census 2010 Number Percent		2018 Number Percent		2023 Number Perc	
12.5 m/s 1965 (17.5 m) 12.5 m) 12.5 m) 1						
White Alone	12,487	53.3%	11,463	50.3%	10,778	48.
Black Alone	10,079	43.0%	10,232	44.9%	10,173	45.
American Indian Alone	32	0.1%	62	0.3%	79	0.
Asian Alone	183	0.8%	340	1.5%	474	2.
Pacific Islander Alone	11	0.0%	11	0.0%	11	0.
Some Other Race Alone	420	1.8%	425	1.9%	449	2.
Two or More Races	227	1.0%	275	1.2%	315	1.
Hispanic Origin (Any Race)	748	3.2%	745	3.3%	783	3,
	7.49		7.45	3.570	/00	9,
Note: Income is expressed in current dollars.						

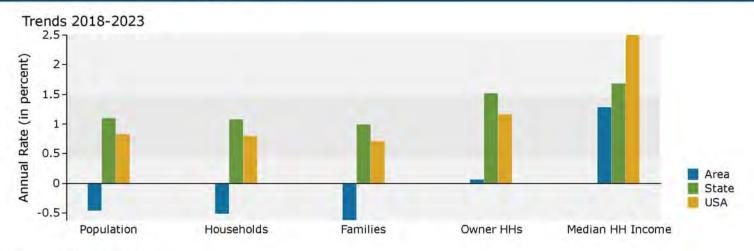
May 14, 2019

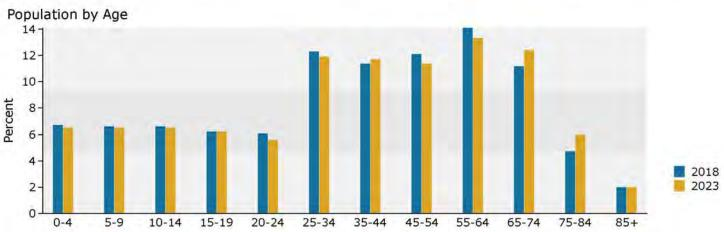


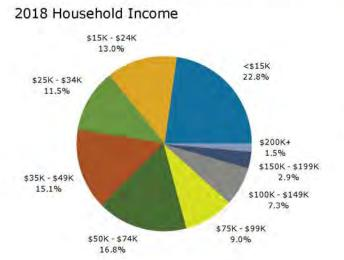
### Demographic and Income Profile

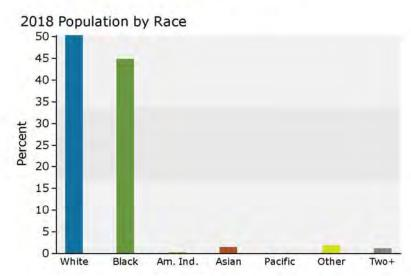
Crisp County, GA Crisp County, GA (13081) Geography: County

Prepared by Esri









2018 Percent Hispanic Origin: 3.3%

Source: U.S. Census Bureau, Census 2010 Summary File 1. Esri forecasts for 2018 and 2023.

May 14, 2019