

# Kaufman, Little Rock, AR 72211





Presented by

### Johnny Mitchum | Executive Broker

Arkansas Real Estate License: EB0043654



Work: (501) 940-3231 | Fax: (501) 907-5958 | Fax: (501) 907-5958

Main: jmitchum@kw.com Office: www.MitchumRealEstate.com

Keller Williams Realty 12814 Cantrell Rd Little Rock, AR 72223





## Kaufman, Little Rock, AR 72211

Property Facts	Public Facts	Listing Facts
Property Type	Land	Land
Property Subtype	Commercial-Vacant Land	Commercial Lot
Number of Units	0	-
Lot Size	0.48 acres	1.15 acres
Lot Dimensions	20909 SF	-
Garage (spaces)	0	-

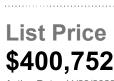
### **Extended Property Facts**

Road	Paved
Utilities	Water - Public, Municipal Electricity, Gas/Natural
Special	Boundary Survey, Legal Description, Other - See Remarks
Exterior Details	
Lot Size - Square Feet	20909 sq ft
Lot Size - Acres	0.480 ac

**Location Features** 

Level, Unimproved, Other - See Remarks

This report contains data and information that is publicly available and/or licensed from third parties and is provided to you on an "as is" and "as available" basis. The information is not verified or guaranteed. Neither this report nor the estimated value of a property is an appraisal of the property. Any valuation shown in this report has been generated by use of proprietary computer software that assembles publicly available property records and certain proprietary data to arrive at an approximate estimate of a property's value. Some portions of this report may have been provided by an RPR user; RPR is not responsible for any content provided by its users. RPR and its information providers shall not be liable for any claim or loss resulting from the content of, or errors or omissions in, information contained in this report.



Active \* Active: 11/29/2023

KELLER WILLIAMS

Active Date: 11/29/2023 Listing ID: 23038227



### **Public Facts**

#### **Owner Information**

Owner Name	GCP HOLDINGS LLC
Mailing Address	977 Conroy Rd Birmingham AL 35222-4424
Vesting	Company/Corporation

#### Legal Description

APN	44L-080-00-033-00
Abbreviated Description	SEC/TWN/RNG/MER:SEC 10 TWN 01N RNG 13W PT W1/2 E1/2 NW NW BEG 861' N & 20' E OF SW COR E140' TO W R/W I-430 N6* W151 7' W118 9' TO E R/W KAUFMAN S 150' TO BEG 10 1N
City/Municipality/Township	Little Rock, AR 72211

#### Assessed Values

Date	Improvements	Land	Total	Тах	
2023	_	\$49,680	\$49,680	\$405	
2022	_	\$49,680	\$49,680	\$371	
2021	_	\$47,040	\$47,040	\$340	
2020	_	\$47,040	\$47,040	\$315	
2019	_	\$47,040	\$47,040	\$293	
2018	_	\$47,040	\$47,040	\$270	
2017	-	\$47,040	\$47,040	\$248	
2016	_	\$3,220	\$3,220	\$225	
2015	_	\$3,220	\$3,220	_	
2014	-	\$3,220	\$3,220	\$226	
2013	_	\$3,220	\$3,220	\$226	
2012	_	\$3,220	\$3,220	\$222	
2011	–	\$3,220	\$3,220	_	
2010	-	_	_	\$186	

#### Mortgage Records

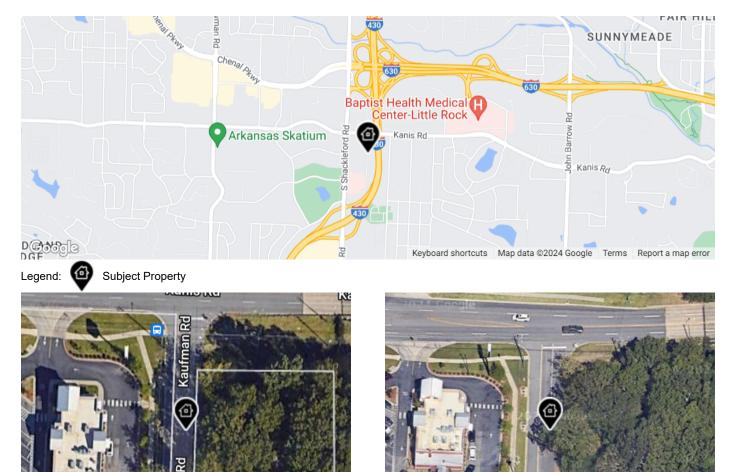
Recording Date	12/27/2023
Lender Name	THE FARMERS & MERCHANTS BANK
Lender Type	Bank
Loan Amount	\$120,000
Document Number	2023067253
Loan Type	Commercial
Contract Date	12/21/2023
Due Date	12/15/2026







### Maps



Legend:

Google

Subject Property

Keyboard shortcuts Map Data Terms Report a map error

Legend:

Google

Subject Property

Map data ©2024 Terms Report a map error





### **Property Photos**







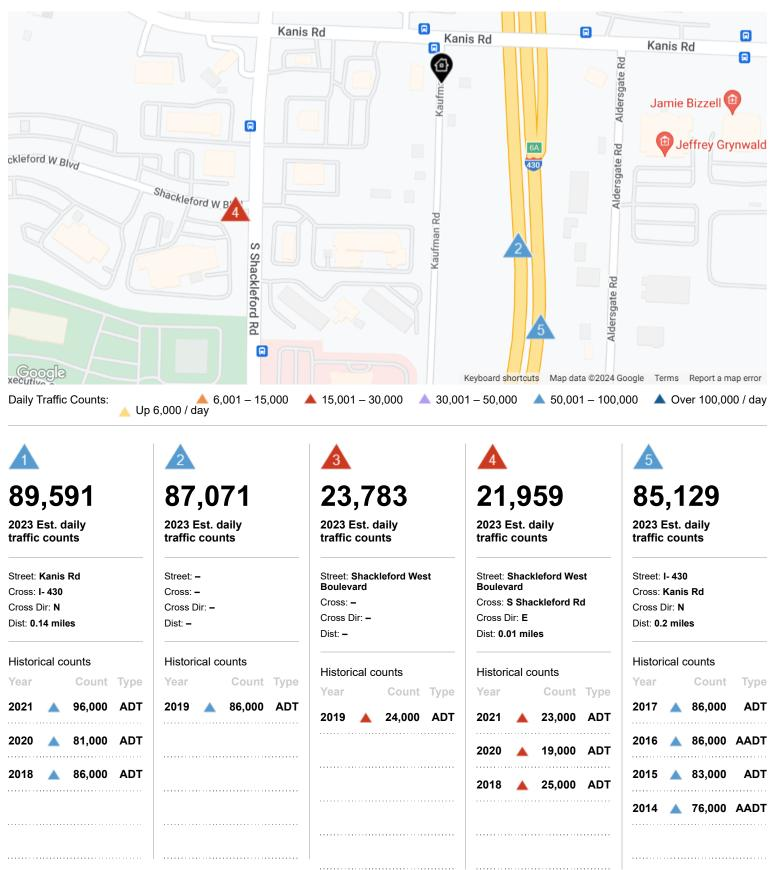
### **Historical Photos**







### **Traffic Counts**



NOTE: Daily Traffic Counts are a mixture of actual and Estimates (\*)

